

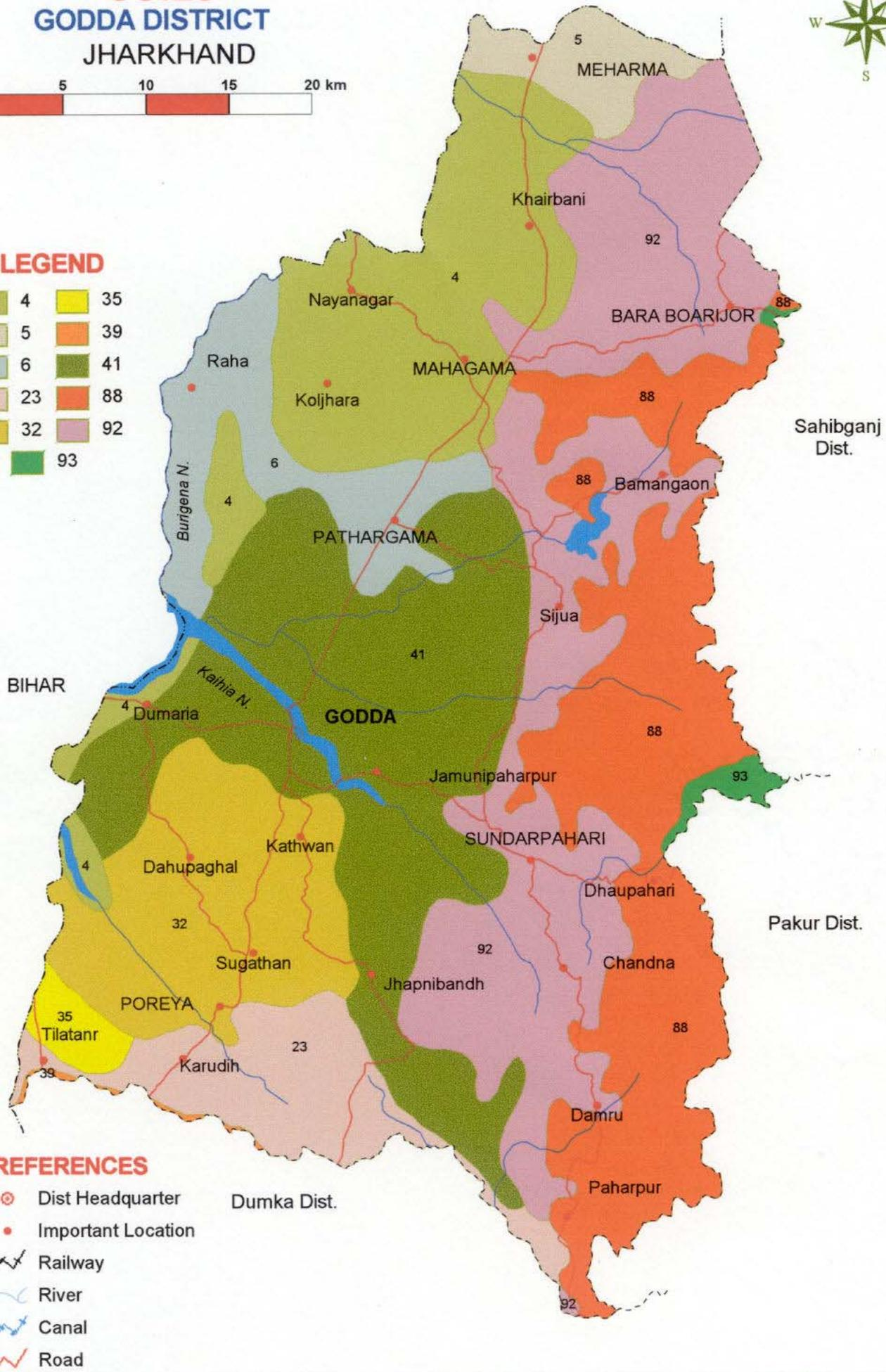
Fig. 2

SOILS GODDA DISTRICT JHARKHAND



LEGEND

	4		35
	5		39
	6		41
	23		88
	32		92
	93		



REFERENCES

- Dist Headquarter Dumka Dist.
- Important Location
- Railway
- River
- Canal
- Road

Fig. - 1

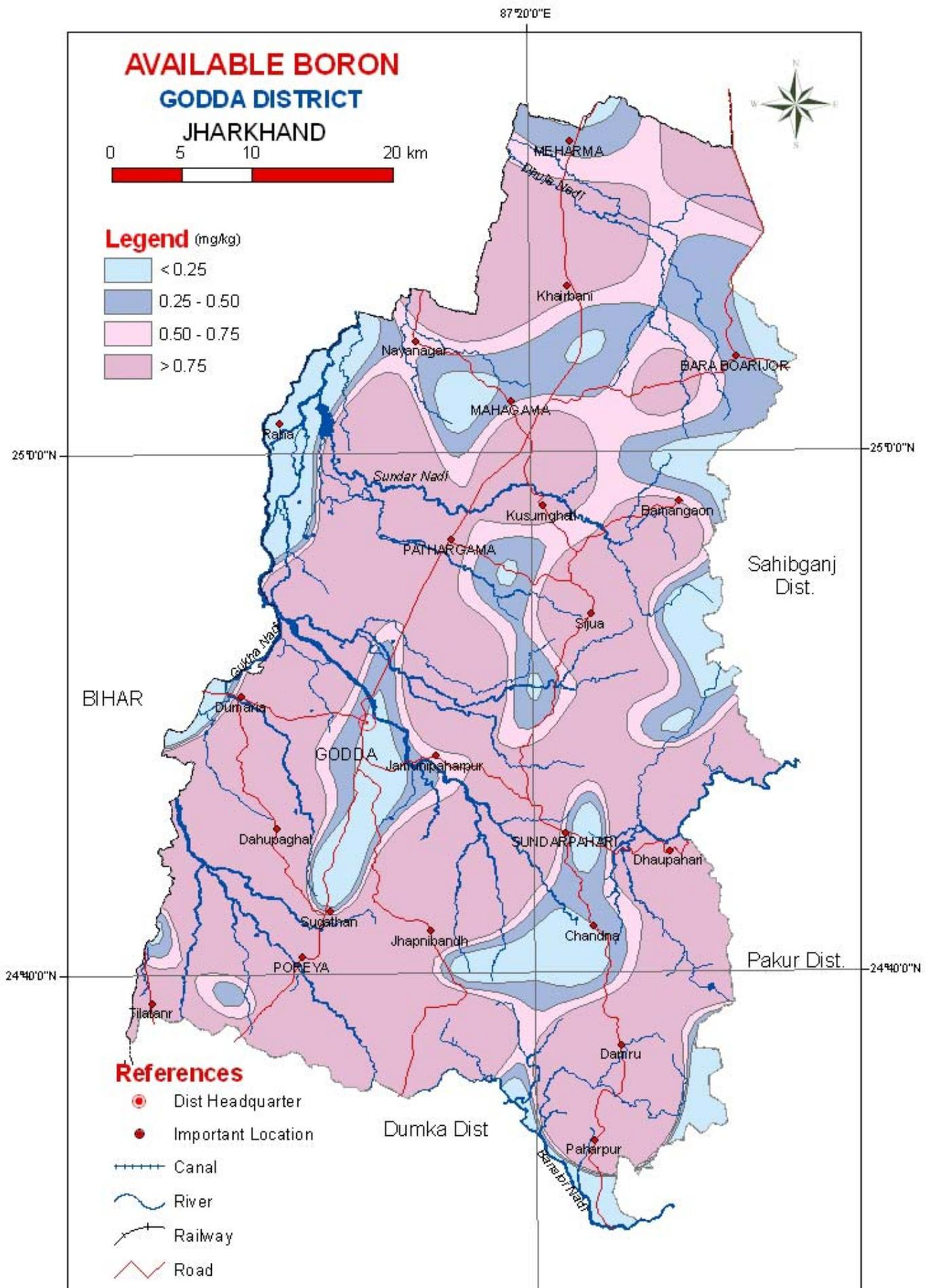


Fig. 12

87°20'0"E

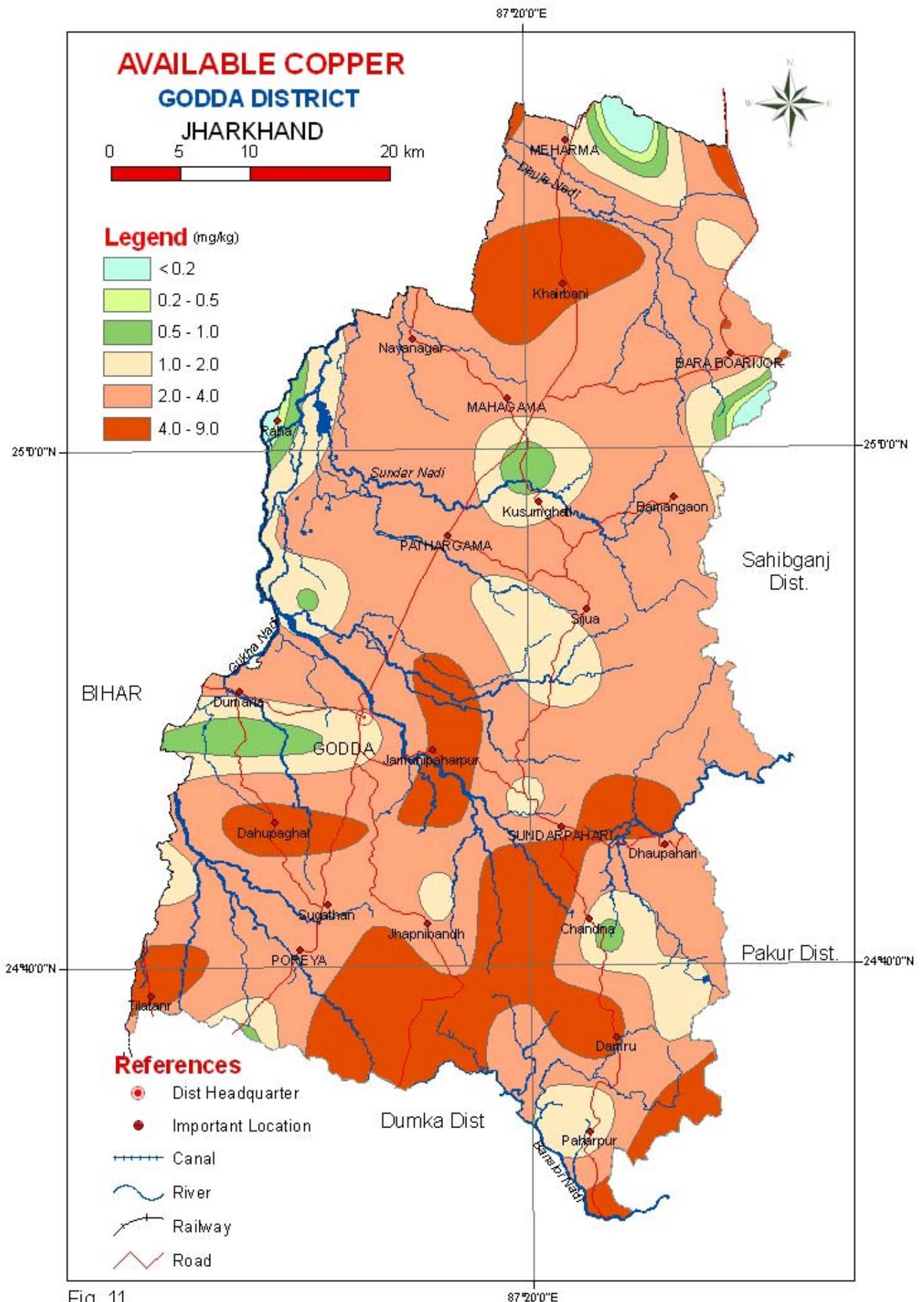


Fig. 11

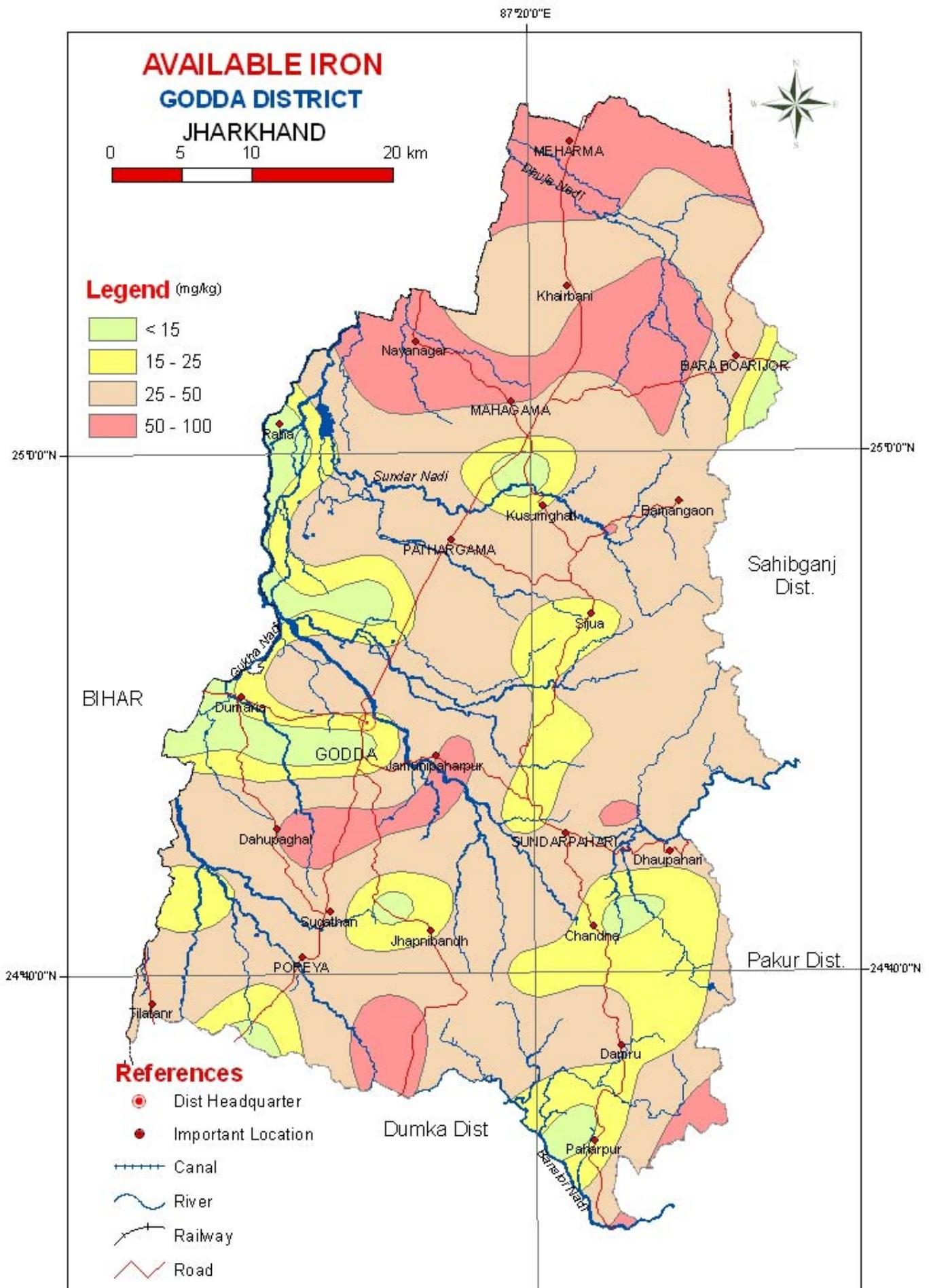


Fig. 8

87°20'0"E

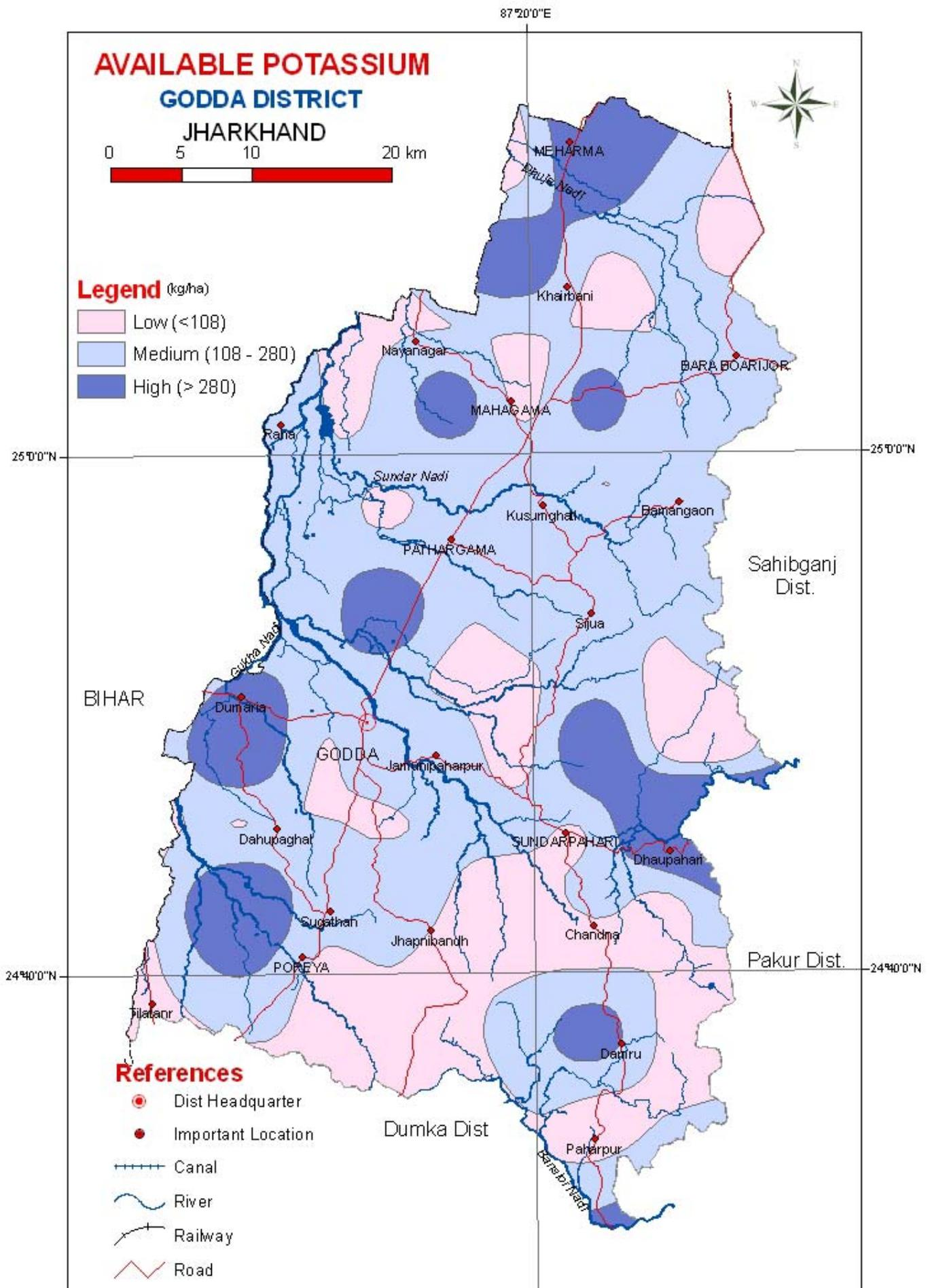


Fig. 6

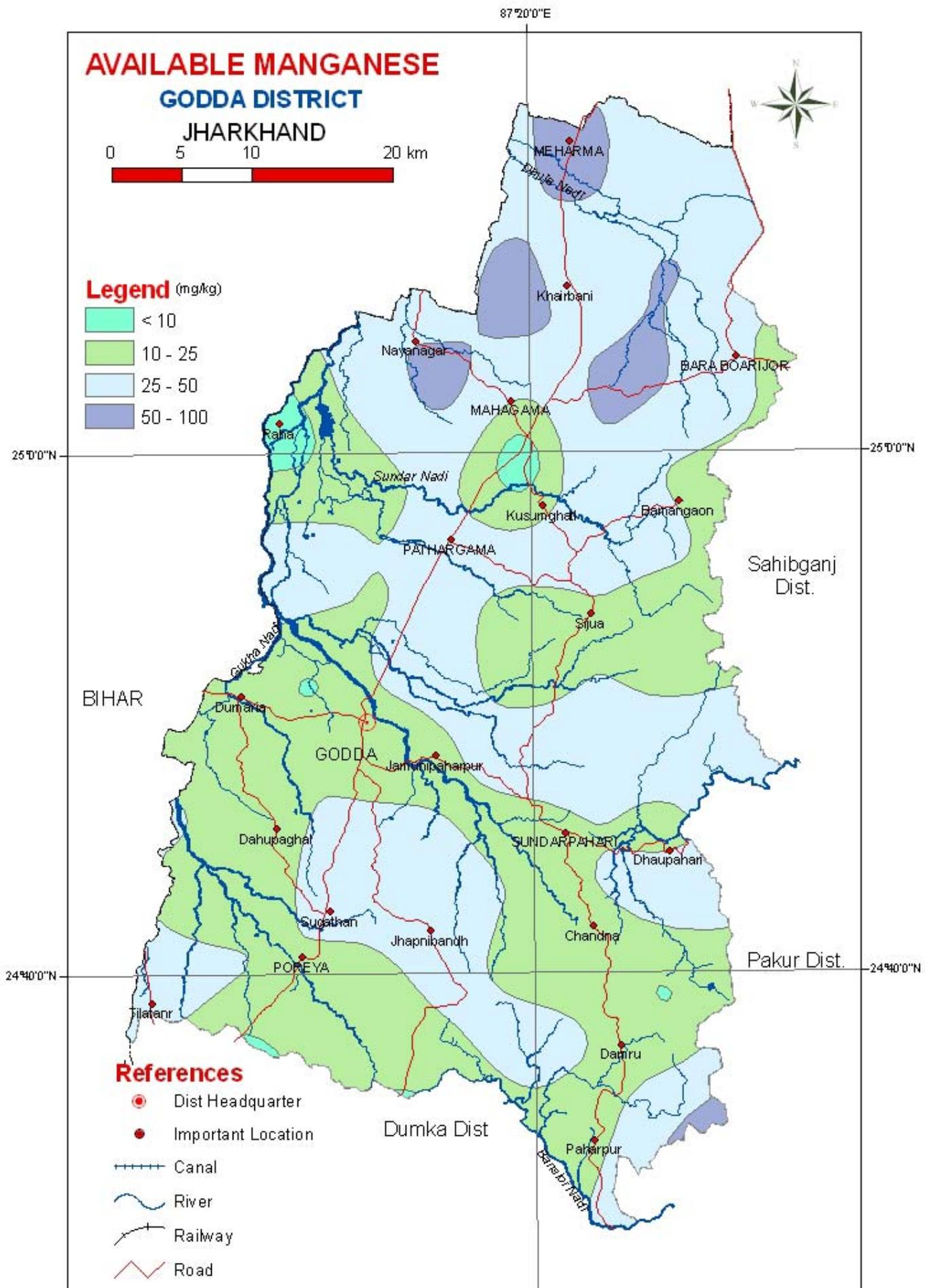


Fig. 9

87°20'0"E

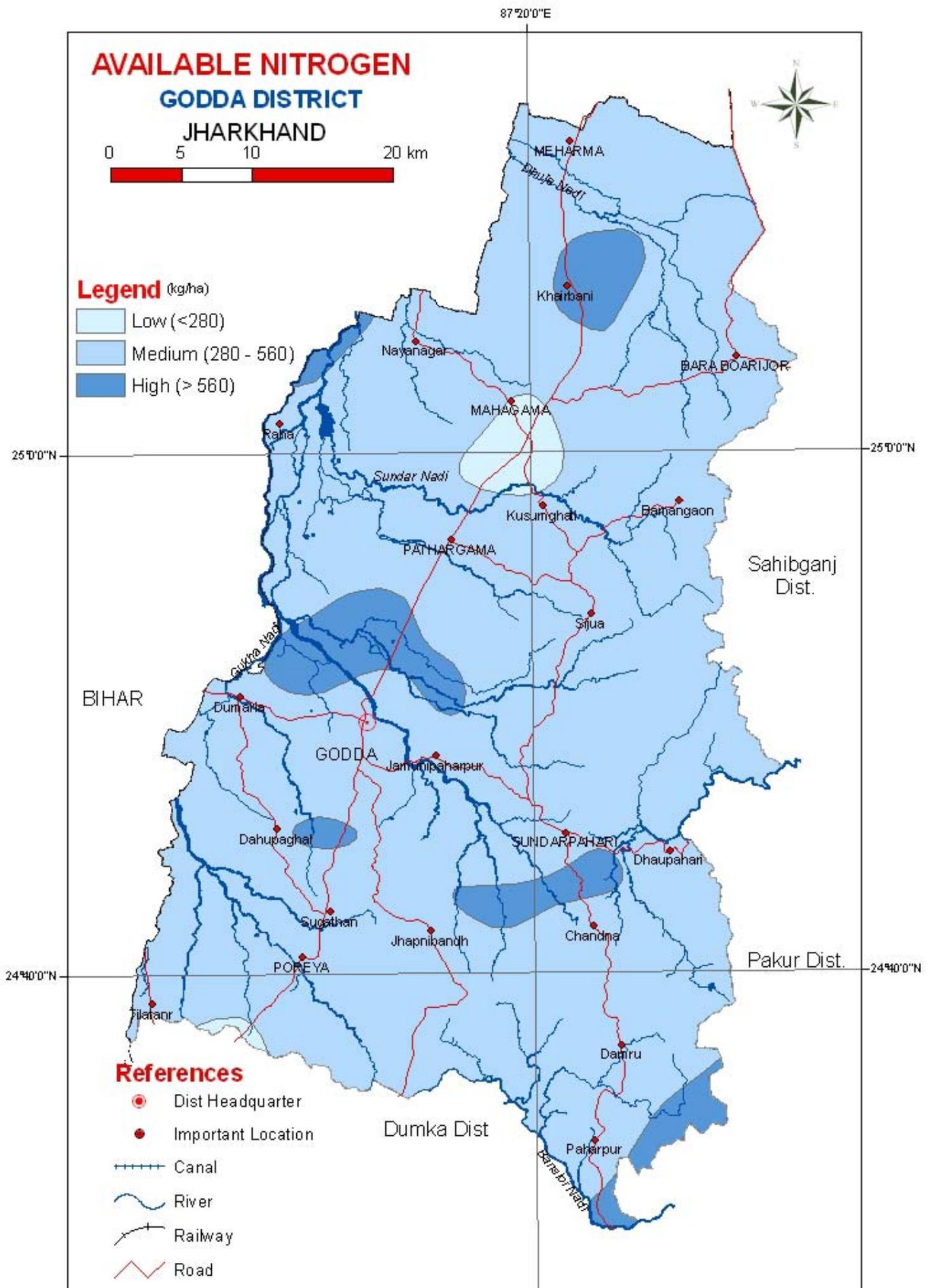


Fig. 4

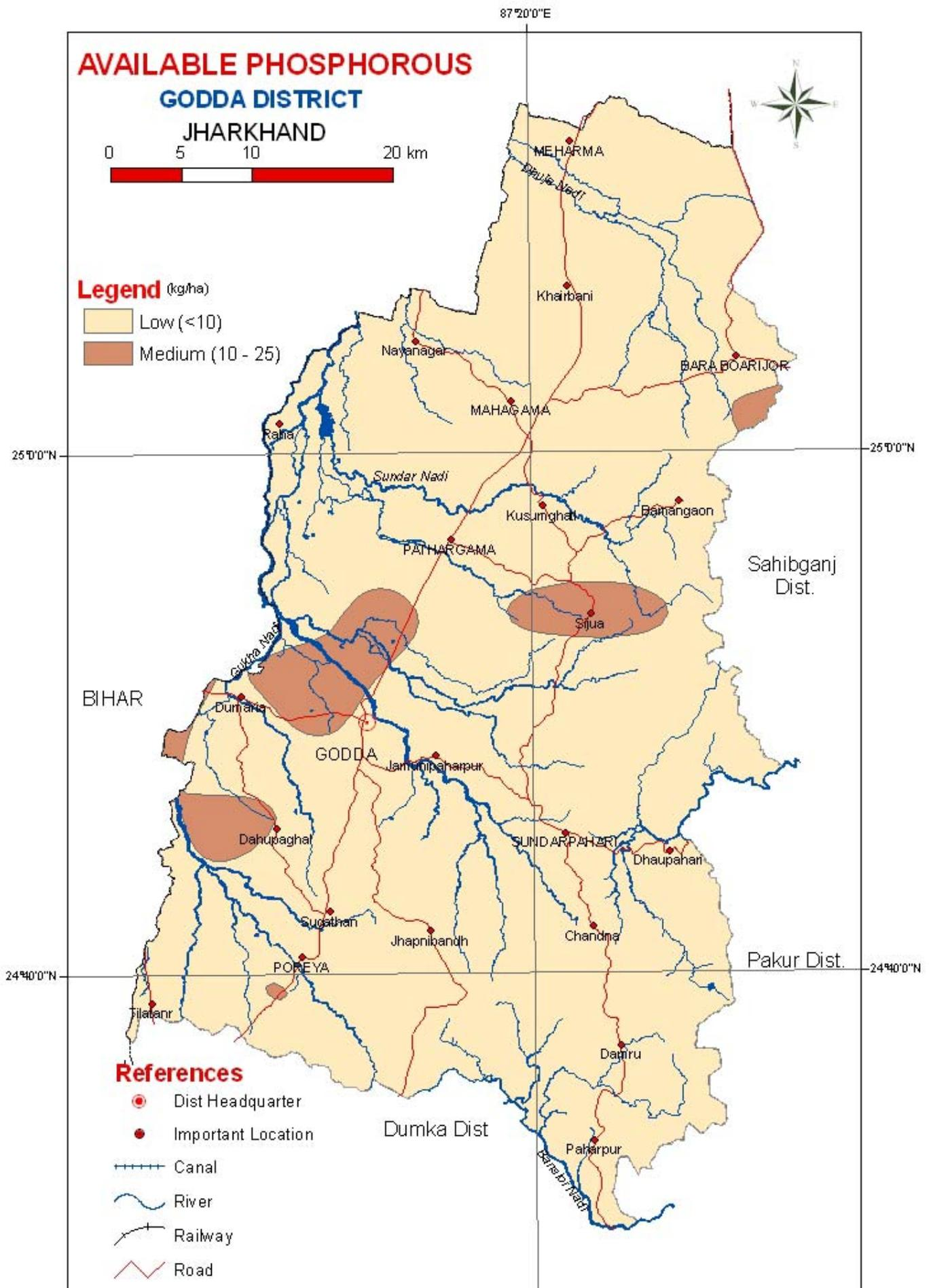


Fig. 5

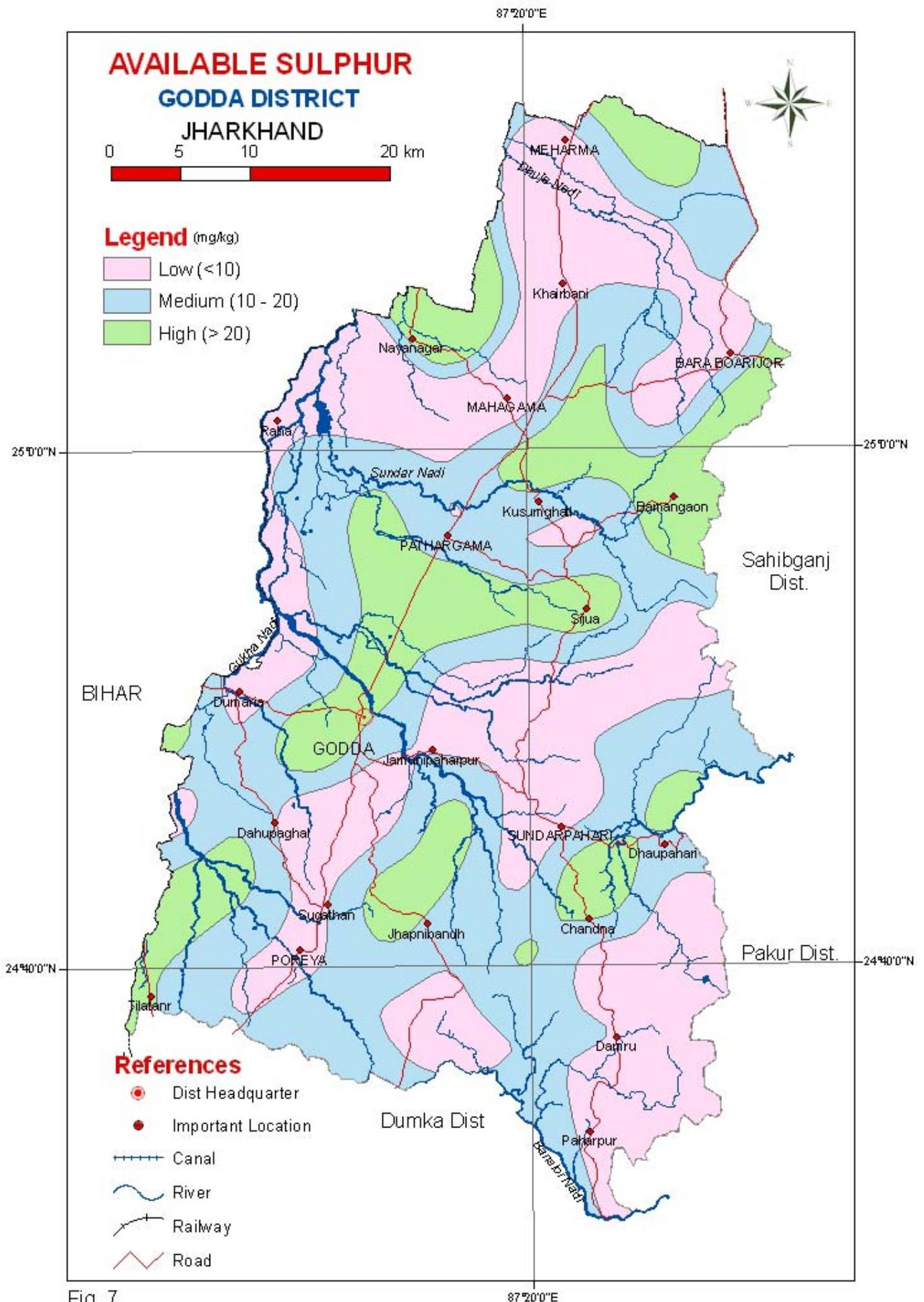


Fig. 7

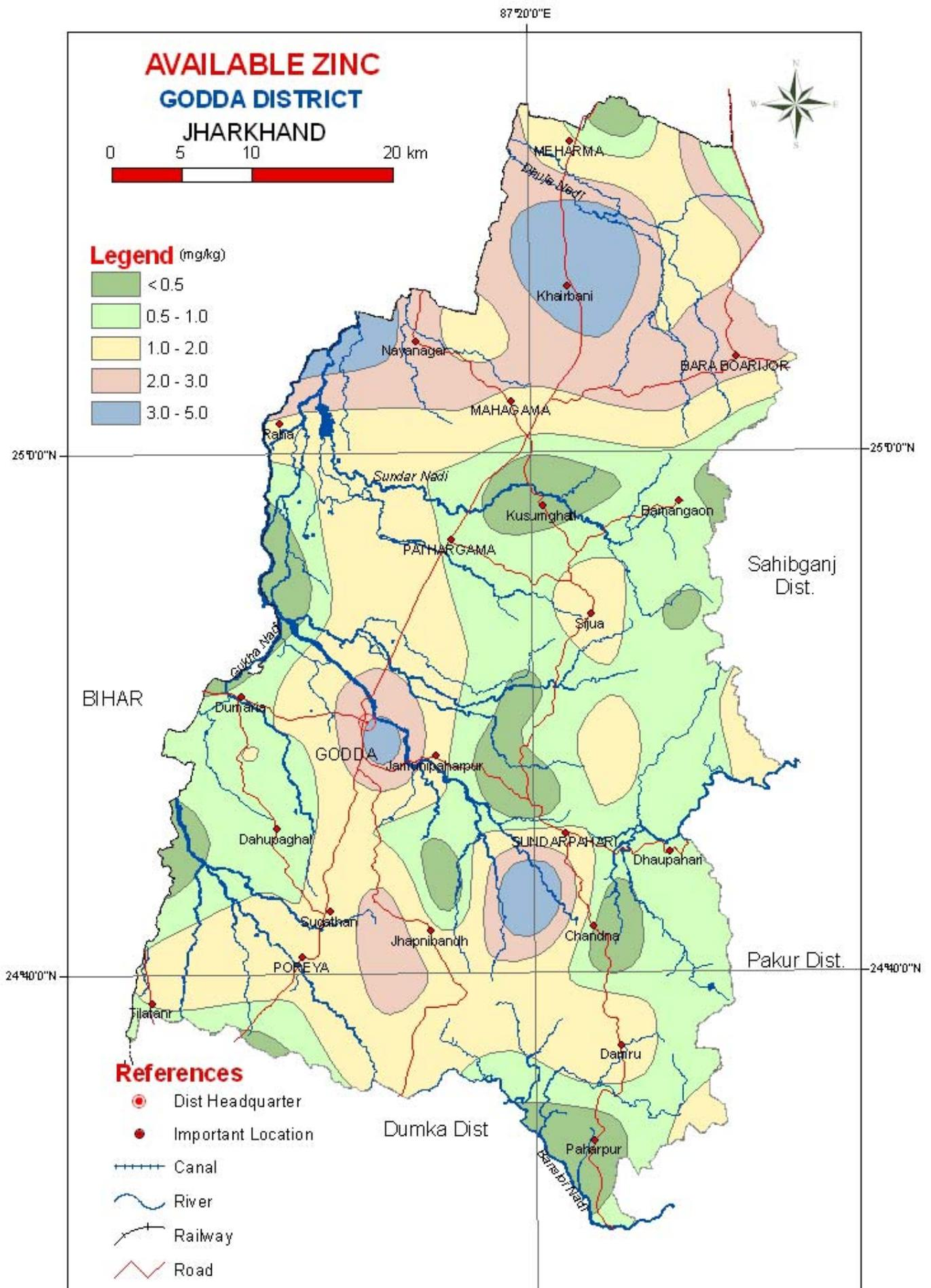


Fig. 10

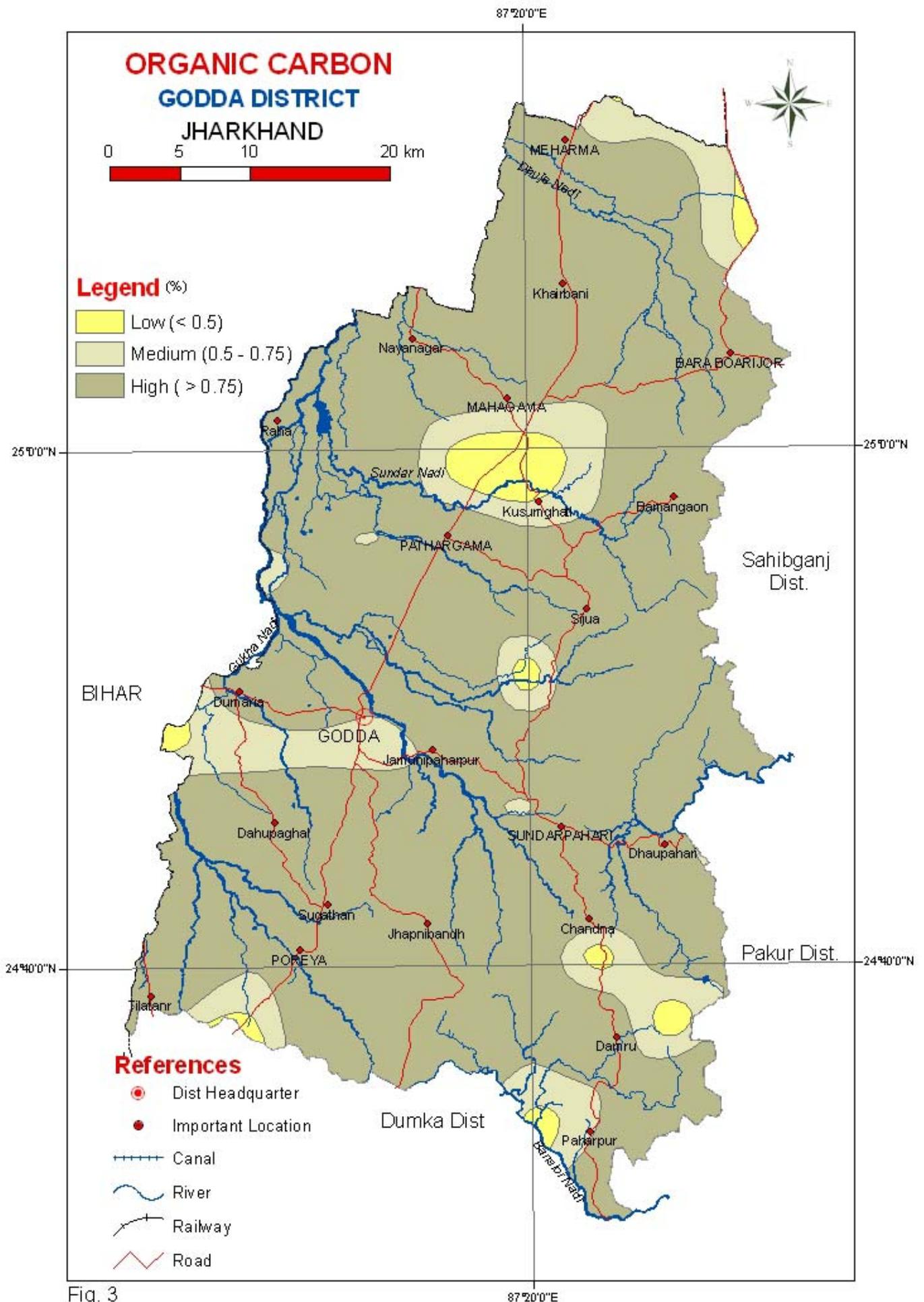


Fig. 3